
Photomontages - Night DUBLIN MOUNTAINS VISITOR CENTRE





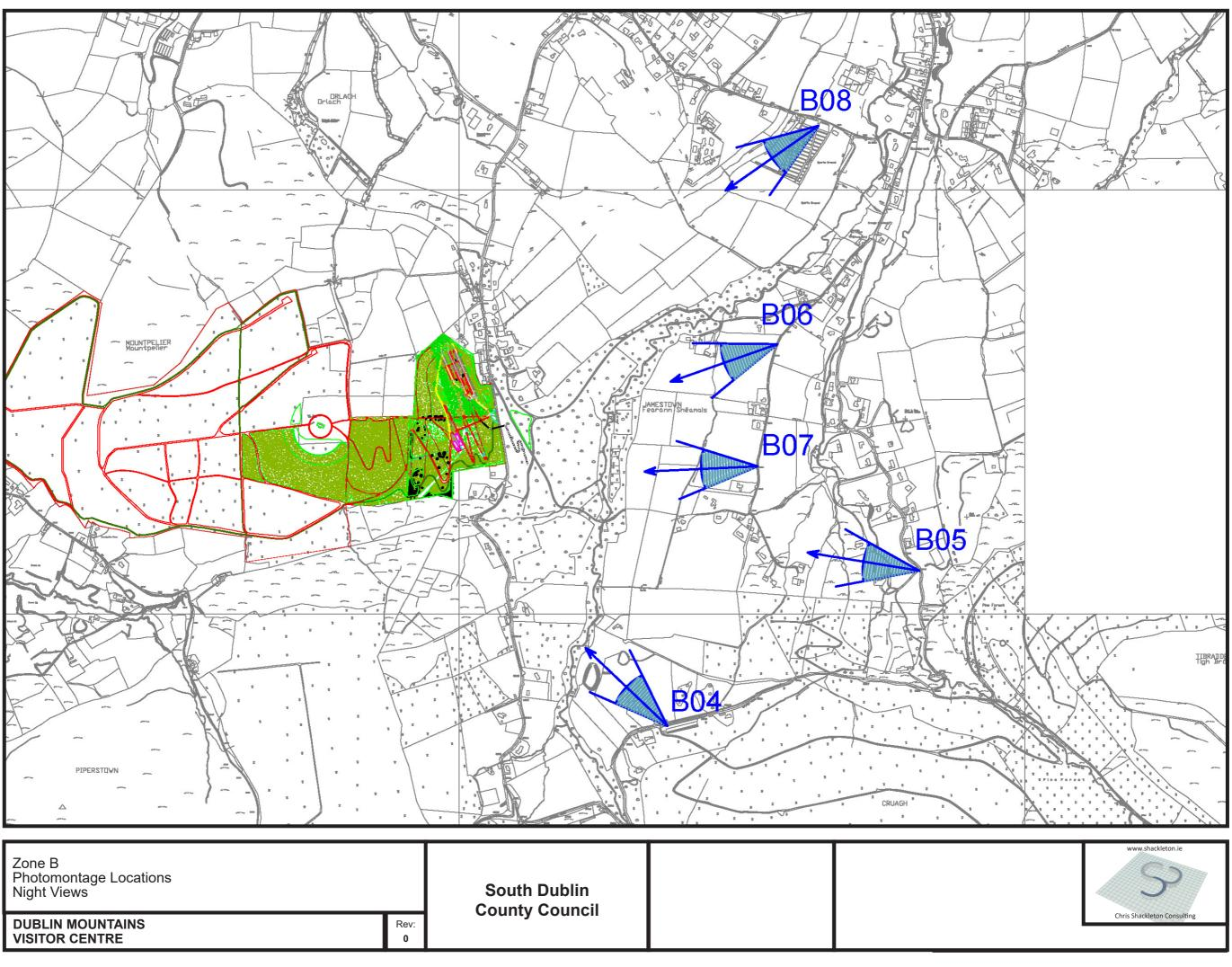
						 J
			_			
		1				
2						
					-	
Chris						
	19 W			resce ls Ro		
		~		alahi		
emai	l: chr	is@s	hack	leton	ie	
				2063		

Contents - Zone B - Mid-range Views - Night

- B04 Cruagh Wood car park looking Northwest towards site
 - Existing
 - Proposed Night- year 5
- B05 R116 looking Northwest towards site on Montpelier Hill.
 - Existing
 - Proposed Night- year 5
- B06 Third-class road (cul de sac) at Jamestown, looking West towards site.
 - Existing
 - Proposed Night- year 5
- B07 Third-class road (cul de sac) at Jamestown, looking Northwest towards site.
 - Existing
 - Proposed Night- year 5
- B08 Mount Venus Cemetery, looking Southwest towards site on Montpelier Hill
 - Existing year 5
 - Proposed Night- year 5

Page 1 of 1

Chris Shackleton Consulting



Zone B Photomontage Locations Night Views		South Dublin County Council	
DUBLIN MOUNTAINS VISITOR CENTRE	Rev: 0		

Name B04			Camera location	Camera Cano
Status Existing Reference: Cruagh Wood car park looking Northwest towards site		South Dublin	712663, 722633, 349.4	Lens Cano HView Angle Nom
		County Council	Target Direction 711744, 723507, 337.1	Date/Time: 25/0
DUBLIN MOUNTAINS VISITOR CENTRE	Rev: 0		, 120001, 001.1	Recommended vie



Camera Canon 6D Lens Canon EF 50mm HView Angle Nominal 40 degrees Date/Time: 25/07/2017 22:10 Recommended viewing distance with both eyes is 500mm.


La solution					
Name	B04 Bropped Night year 5			Camera location	Camera Car Lens Car
Status Reference:	Proposed Night- year 5 Cruagh Wood car park looking Northwest towards site		South Dublin	712663, 722633, 349.4	HView Angle Nor
	looking Northwest towards site		County Council	Target Direction 711744, 723507, 337.1	Date/Time: 25/
	JNTAINS	Rev: 0		711744, 723507, 337.1	
VISITOR CEI		U			Recommended v



Camera Canon 6D Lens Canon EF 50mm HView Angle Nominal 40 degrees Date/Time: 25/07/2017 22:10 Recommended viewing distance with both eyes is 500mm.

	Hilling and the second second			
			· *	
		Care in-all		
Name Status	B05 Existing		Camera location	Camera Car Lens Car

Name Status Reference:	B05 Existing R116 looking Northwest towards site on Montpelier Hill.		South Dublin County Council	Camera location 713553, 723182, 246.5 Target Direction	Camera Can Lens Can HView Angle Non Date/Time: 25/0
DUBLIN MO VISITOR CE		Rev: 0		711528, 723512, 224.2	Recommended vi




non 6D non EF 50mm minal 40 degrees /07/2017 21:55 /iewing distance with both eyes is 500mm.

Name Status Reference:	B05 Proposed Night- year 5 R116 looking Northwest towards	South Dublin	Camera location 713553, 723182, 246.5	Camera Ca Lens Ca HView Angle No
				्य
				1 A.M.
		(Non-contraction)	*	
	- All Andrews and A			

Reference:	R116 looking Northwest towards site on Montpelier Hill.		South Dublin County Council	713553, 723182, 246.5 Target Direction
DUBLIN MO		Rev: 0		711528, 723512, 224.2

Date/Time: 25/07/2017 21:55



Camera Canon 6D Lens Canon EF 50mm HView Angle Nominal 40 degrees Chris Shackleton Consulting Recommended viewing distance with both eyes is 500mm.

Name Status Reference: DUBLIN MO VISITOR CE	looking West towards site.	Rev: 0	South Dublin County Council	Camera location 713052, 723983, 194.6 Target Direction 712216, 723689, 280.2	Camera Can Lens Can HView Angle Nor Date/Time: 25/0 Recommended vie

	Г	



non 6D non EF 50mm minal 40 degrees

07/2017 21:33

www.shackleton.ie

Chris Shackleton Consulting

Recommended viewing distance with both eyes is 500mm.

Name Status	B06 Proposed Night, year 5			Camera location	Camera Cano Lens Cano
Reference	Proposed Night- year 5 ce: Third-class road (cul de sac) at Jamestown looking West towards site.	,	South Dublin County Council	713052, 723983, 194.6	HView Angle Nom Date/Time: 25/0
DUBLIN VISITOR	MOUNTAINS CENTRE	Rev: 0		Target Direction 712216, 723689, 280.2	Recommended vie



non 6D non EF 50mm ninal 40 degrees

07/2017 21:33

Chris Shackleton Consulting

Recommended viewing distance with both eyes is 500mm.

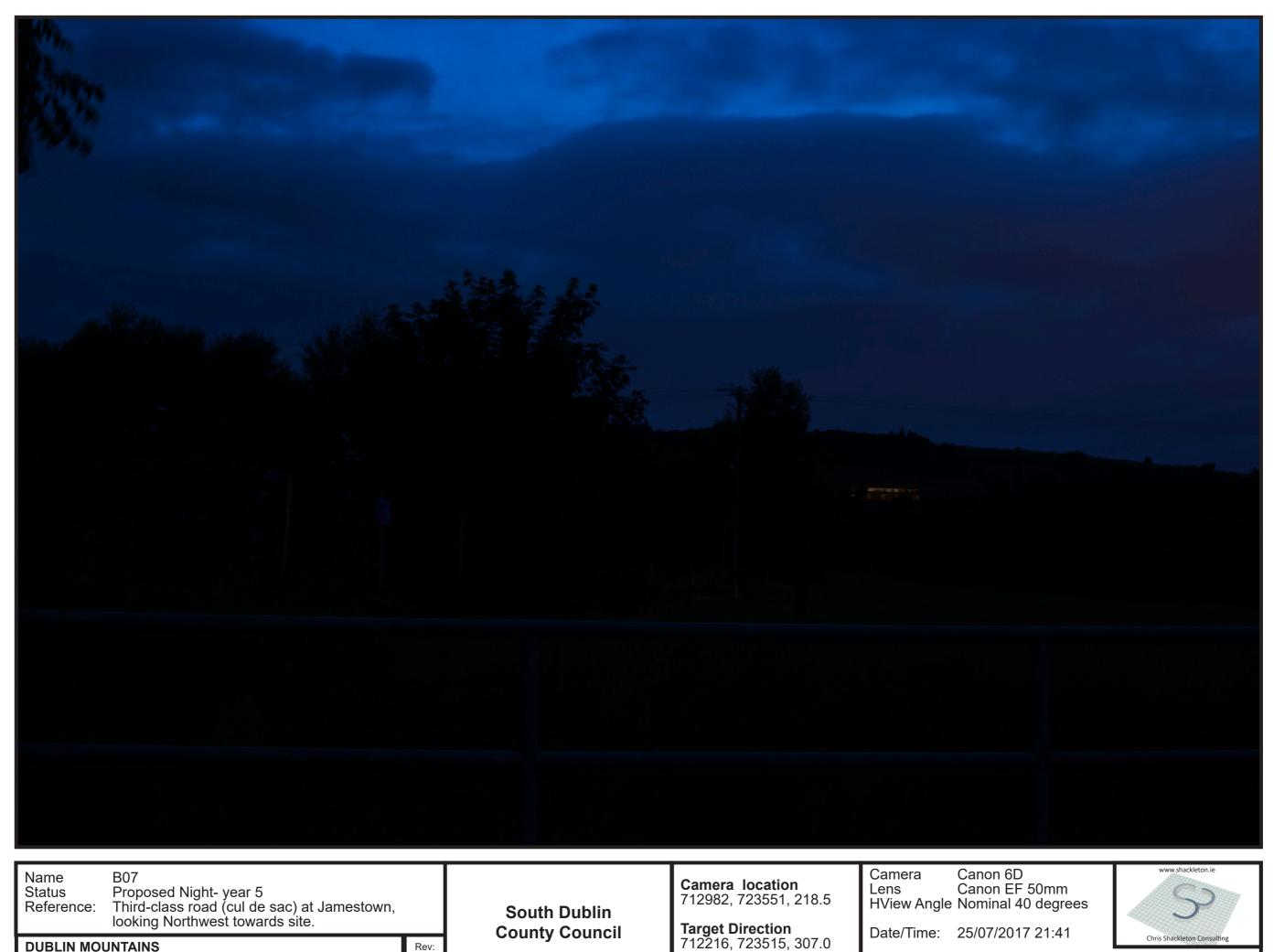


Name Status Reference:	B07 Existing Third-class road (cul de sac) at Jamestown, looking Northwest towards site.		South Dublin	Camera location 712982, 723551, 218.5	Camera C Lens C HView Angle N
DUBLIN MOUNTAINS VISITOR CENTRE		Rev:	County Council	Target Direction 712216, 723515, 307.0	Date/Time: 2
		0			Recommended

5/07/2017 21:41

viewing distance with both eyes is 500mm.

Chris Shackleton Consulting



Rev:
0

DUBLIN MOUNTAINS VISITOR CENTRE




Date/Time: 25/07/2017 21:41

Recommended viewing distance with both eyes is 500mm.

Chris Shackleton Consulting


ATT The	

Name Status Reference:	B08 Existing Mount Venus Cemetery, looking Southwest towards site on Montpelie	er Hill	South Dublin County Council	Camera location 713197, 724755, 161.0 Target Direction	Camera Lens HView Angle Date/Time:	Cano Cano Nomi 25/07
DUBLIN MO VISITOR CE		Rev: 0		711656, 723680, 319.3	Recommend	



non 6D non EF 50mm minal 40 degrees /07/2017 21:21 /iewing distance with both eyes is 500mm.

Name Status Reference:	B08 Proposed Night- year 5 Mount Venus Cemetery, looking Southwest towards site on Montpelie	er Hill	South Dublin County Council	Camera location 713197, 724755, 161.0 Target Direction	Lens HView Angle	Cano Cano Nomi 25/07
DUBLIN MO VISITOR CE		Rev: 0	County Council	711656, 723680, 319.3	Recommende	



non 6D non EF 50mm minal 40 degrees 707/2017 21:21 Viewing distance with both eyes is 500mm.



ł

